

SCALE: 1" = 20'

NOTE: THE PARKING CONFIGURATION SHOULD PROVIDE ADEQUATE AREA FOR THREE (3) MID-SIZE VEHICLES. VEHICLES SHOWN ARE APPROXIMATELY 8'x16'

VEHICLE SIZES. STALLS SHALL BE ASSIGNED & MANAGED BY BUILDING OWNER

FOR ASSIGNED ON-SITE PARKING SCENARIOS.



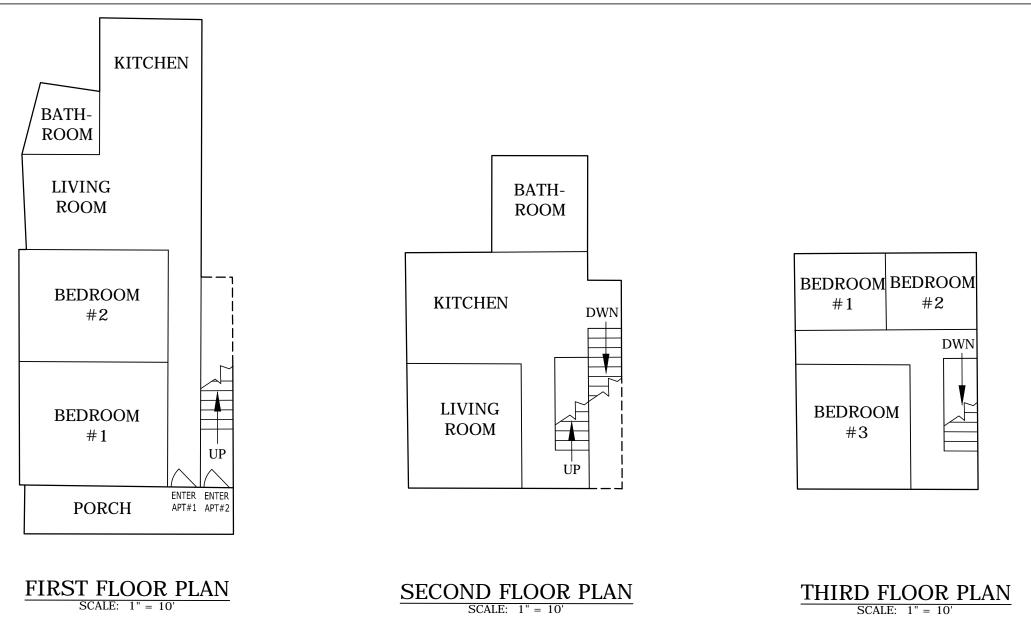
PHOTOGRAPH NO. 2
LEFT FRONT VIEW

### ZONING BOARD APPROVAL

APPROVED AT A MEETING OF THE CITY OF ORANGE TOWNSHIP BOARD OF ADJUSTMENT HELD ON \_\_\_\_\_\_.

DATE
DATE

**ENGINEER** 



## APPROXIMATE EXISTING FLOOR PLANS

SCALE: 1" = 10'

NOTE: THE APPROXIMATE EXISTING FLOOR PLANS SHOWN IS BASED ON THE SITE SURVEY BUILDING FOOTPRINT LAYOUT AND COORDINATED WITH THE OWNER/APPLICANT FOR UNIT CONFIGURATIONS.



PHOTOGRAPH NO. 4
REAR CENTER VIEW



PHOTOGRAPH NO. 1
FRONT CENTER VIEW

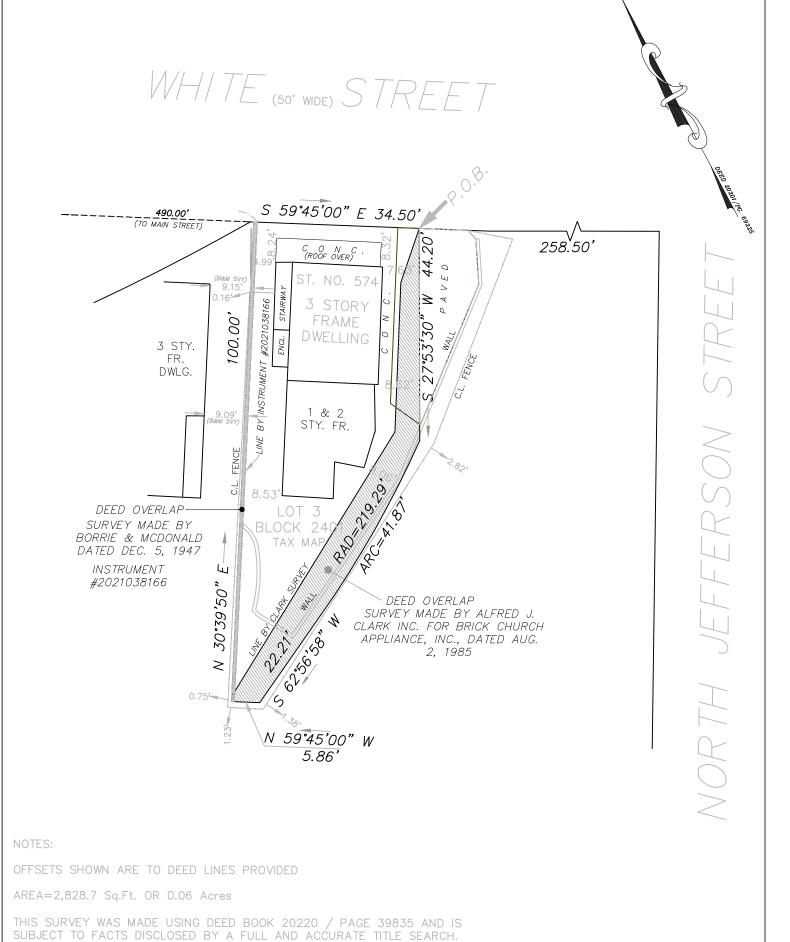
# REFERENCE:

THE BOUNDARY & EXISTING FEATURES SHOWN HERON AS THE EXISTING CONDITIONS AND BASEMAP IS BASED ON AN AUTOCAD ELECTRONIC FILE PROVIDED TO THE OWNER, SURVEY "MAP OF PROPERTY" LOCATED AT ORANGE, ESSEX COUNTY, NJ; SURVEY NO. 24018; CERTFIED TO ISAAC MORADI, ST NO. 574 WHITE STREET, PREPARED BY RICHARD T. WATSON, PLS, (BORRIE, McDONALD, & WATSON LAND SURVEYORS), DATED FEBRUARY 19, 2024.



PHOTOGRAPH NO. 3
RIGHT FRONT VIEW

NOTE: SITE PHOTOGRAPHS TAKEN AS PART OF A SITE INSPECTION BY MARUCCI ENGINEERING ASSOCIATES, LLC ON MAY 14, 2024.



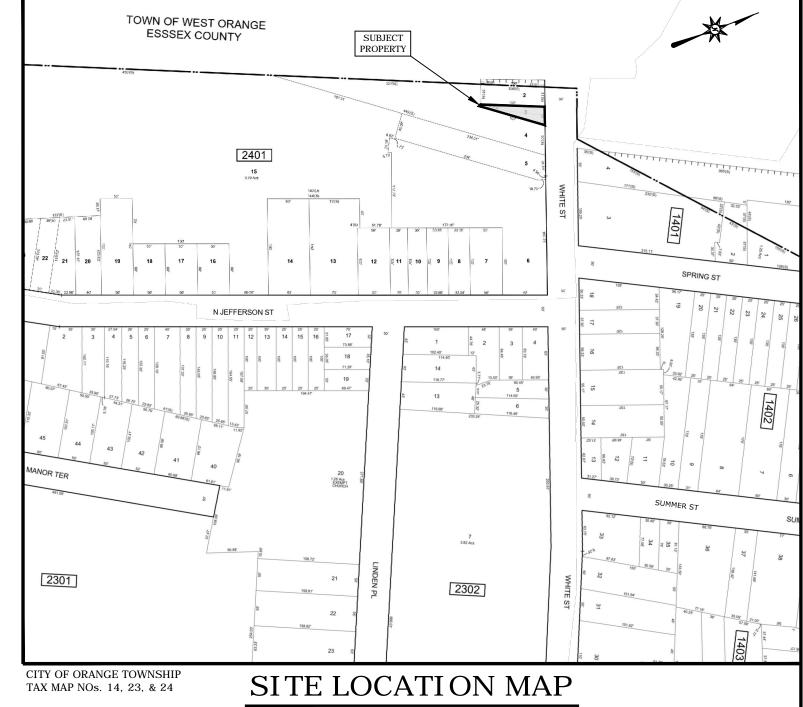
EXISTING CONDITIONS PLAN

SCALE: 1'' = 20'

OWNER:
ISAAC MORADI
520 ELM STREET
KEARNY, NJ 07032

APPLICANT:

DANIEL MORADI
520 ELM STREET
KEARNY, NJ 07032



### ZONING COMPLIANCE:

PROPOSED USE:

### ZONE DATA

ZONE: MX-2; MIXED USE MEDIUM DENSITY RESIDENTIAL AND CENTRAL BUSINESS

SCALE: 1'' = 150'

PERMITTED USES: LOW-RISE RESIDENTIAL APARTMENTS

EXISTING USE: SINGLE FAMILY RESIDENTIAL DWELLING

NOTE: BULK AND SETBACK CONDITIONS ARE EXISTING, NON-CONFORMING. NO CHANGES ARE PROPOSED

#### CHAPTER 210. DEVELOPMENT REGULATIONS ARTICLE IV. ZONING REGULATIONS AND ZONING MAP

TWO-FAMILY RESIDENTIAL DWELLING

SECTION 210-19.7: CONVERSION FROM ONE OR TWO-FAMILY DWELLING TO THREE FAMILY DWELLING "IN ANY DISTRICT WHICH PERMITS A RESIDENTIAL STRUCTURE OF TWO OR MORE DWELLINGS, AN EXISTING BUILDING OR DWELLING MAY BE CONVERTED INTO A MAXIMUM OF THREE DWELLING UNITS, PROVIDED THAT THE LOT UPON WHICH SAID BUILDING OR DWELLING IS LOCATED IS NOT LESS THAN 40 FEET WIDE AND THAT THERE SHALL BE A LOT AREA OF AT LEAST 2,500 SQUARE FEET FOR EACH DWELLING UNIT, WHICH LOT AREA SHALL BE MEASURED WITHIN 110 FEET FROM THE FRONT STREET LINE, THAT OFF-STREET PARKING SHALL BE PROVIDED IN ACCORDANCE WITH THE REQUIREMENTS OF THIS CHAPTER AND THAT EACH DWELLING UNIT SHALL HAVE AN INDEPENDENT MEAN OR INGRESS AND EGRESS WHICH SHALL BE ENCLOSED WITHIN THE

EXISTING LOT WIDTH = 34.50 FEET [PLUS 10.11 FEET EASEMENT AREA] = 44.61 FEET

REQUIRED LOT AREA = 2,500 SF PER UNIT [2 UNITS] = 5,000.00 SF EXISTING LOT AREA = 2,828.7 SF [PLUS 318 SF EASEMENT AREA] = 3,146.7 SF

SECTION 210-29-1: OFF-STREET PARKING HOUSE OR DWELLING UNIT IN ALL OTHER ZONES EXCEPT TVO

SECTION 210-29-1: OFF-STREET PARKING
HOUSE OR DWELLING UNIT IN ALL OTHER ZONES EXCEPT TVO

REQUIRED:
1 PARKING SPACE FOR EACH 2/3 DWELLING UNIT
TWO DWELLING UNITS REQUIRES THREE (3) PARKING SPACES

PROPOSED:
3 PARKING SPACES.
1 SPACE FOR THE TWO-BEDROOM UNIT
2 TANDEM SPACES FOR THE THREE-BEDROOM UNIT

DENSITY (EXCEPTION): MUNICIPAL LAND USE LAW (MLUL) SECTION 40: 55D-70(D) (5)

"THE ZONING BOARD OF ADJUSTMENT SHALL HAVE POWER TO, IN PARTICULAR CASES FOR SPECIAL REASONS, GRANT A VARIANCE TO ALLOW DEPARTURE FROM THE REGULATIONS, AN INCREASE IN PERMITTED DENSITY, EXCEPT AS APPLIED TO THE REQUIRED LOT AREA FOR A LOT OR LOTS FOR DETACHED ONE OR TWO DWELLING UNIT BUILDINGS, WHICH LOT OR LOTS EITHER ARE ISOLATED LOTS OR LOTS RESULTING FROM A MINOR SUBDIVISION".

- 1. THE PROPERTY IS KNOWN AND DESIGNATED AS LOT 3 WITHIN BLOCK 2401, AS SHOWN ON THE TAX MAP OF THE CITY OF ORANGE TOWNSHIP, SHEET NO. 24, AND CONTAINING APPROXIMATELY 0.06± ACRES (2,828.7± SF). THE SUBJECT PROPERTY IS SITUATED WITHIN THE MX-2, MIXED USE MEDIUM DENSITY RESIDENTIAL AND CENTRAL BUSINESS ZONE DISTRICT.
- 2. THIS PLAN HAS BEEN PREPARED FOR THE PURPOSES OF PROVIDING EXHIBITS AND DETAILED INFORMATION ON THE EXISTING TWO-FAMILY RESIDENTIAL DWELLING AS IT RELATES TO THE PREVIOUSLY CONSTRUCTED STRUCTURE SETUP AS A TWO-FAMILY MULTI-FAMILY STRUCTURE IN ZONE DISTRICT THAT ONLY PERMITS SINGLE FAMILY HOMES AND LOW-RISE APARTMENTS.
- 3. THERE ARE NO NEW BUILDING SERVICE UTILITY LATERALS PROPOSED WITH THIS APPLICATION. THE EXISTING BUILDING AND FEATURES ARE TO REMAIN.
- 4. THERE ARE NO SITE IMPROVEMENTS PROPOSED WITH THIS APPLICATION. THE PROPOSED APPLICANT IS STRICTLY SEEKING APPROVAL FOR THE EXISTING NON-CONFORMING STRUCTURE TO REMAIN AS A TWO-FAMILY RESIDENTIAL DWELLING.
- 5. THE SUBJECT PROPERTY IN ITS ENTIRETY IS <u>NOT</u> LOCATED WITHIN A FLOOD ZONE.
- 6. THERE DOES NOT APPEAR TO BE WETLANDS ON THE SUBJECT PROPERTY.

# MARUCCI ENGINEERING ASSOCIATES, LLC

# ENGINEERS-SURVEYORS-PLANNERS

POST OFFICE BOX 509
CEDAR KNOLLS, NEW JERSEY 07927
TEL./FAX: (973) 887-3066

NEW JERSEY STATE BOARD OF PROFESSIONAL ENGINEERS & LAND SURVEYORS

CERTIFICATE OF AUTHORIZATION: No. 24GA28082400

### SITE VARIANCE PLAN

PROPOSED TWO-FAMILY RESIDENTIAL DWELLING

574 WHITE STREET

BLOCK 2401 - LOT 3

ESSEX COUNTY NEW JERSEY

ANTHONY MARUCCI

PROFESSIONAL ENGINEER & LAND SURVEYOR, N.J. LIC. No. 25573

PROFESSIONAL PLANNER, N.J. LIC. No. 2124

CITY OF ORANGE TOWNSHIP

24-12 05/15/2024

DRAWN BY DESIGNED BY

RM RM

SCALE CHECKED BY

1"=20' AM

SHEET NO. 1 of 1

NOTICE—
THIS DRAWING AND ALL INFORMATION CONTAINED HEREIN IS AUTHORIZED FOR USE ONLY BY THE PARTY FOR WHOM THE WORK WAS CONTRACTED OR TO WHOM IT IS CERTIFIED.

THIS DRAWING MAY NOT BE COPIED, REUSED, DISCLOSED, DISTRIBUTED OR RELIED UPON FOR ANY OTHER PURPOSE WITHOUT THE WRITTEN CONSENT OF M.E.A., LLC.

COPYRIGHT 2024 MARUCCI ENGINEERING ASSOCIATES, LLC ALL RIGHTS RESERVED

TOTAL THIS DRAWING MAY NOT BE COPIED, REUSED, DISCLOSED, DISTRIBUTED OR RELIED UPON FOR ANY OTHER PURPOSE WITHOUT THE WRITTEN CONSENT OF M.E.A., LLC.

HORIZONTAL: 1"=20'
GRAPHIC SCALE IN FEET

REVISION
NO. DATE
REVISION
REVISION